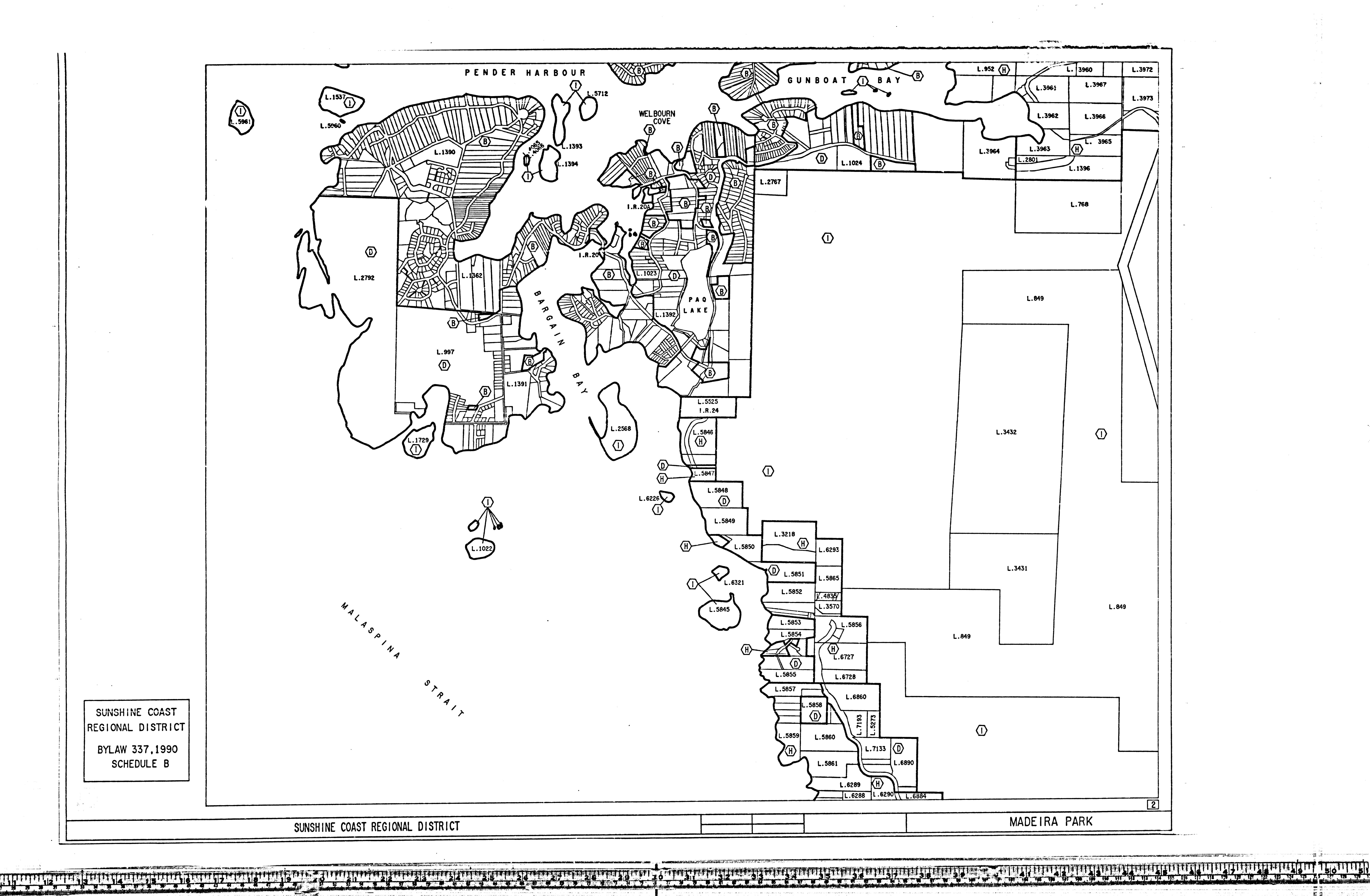
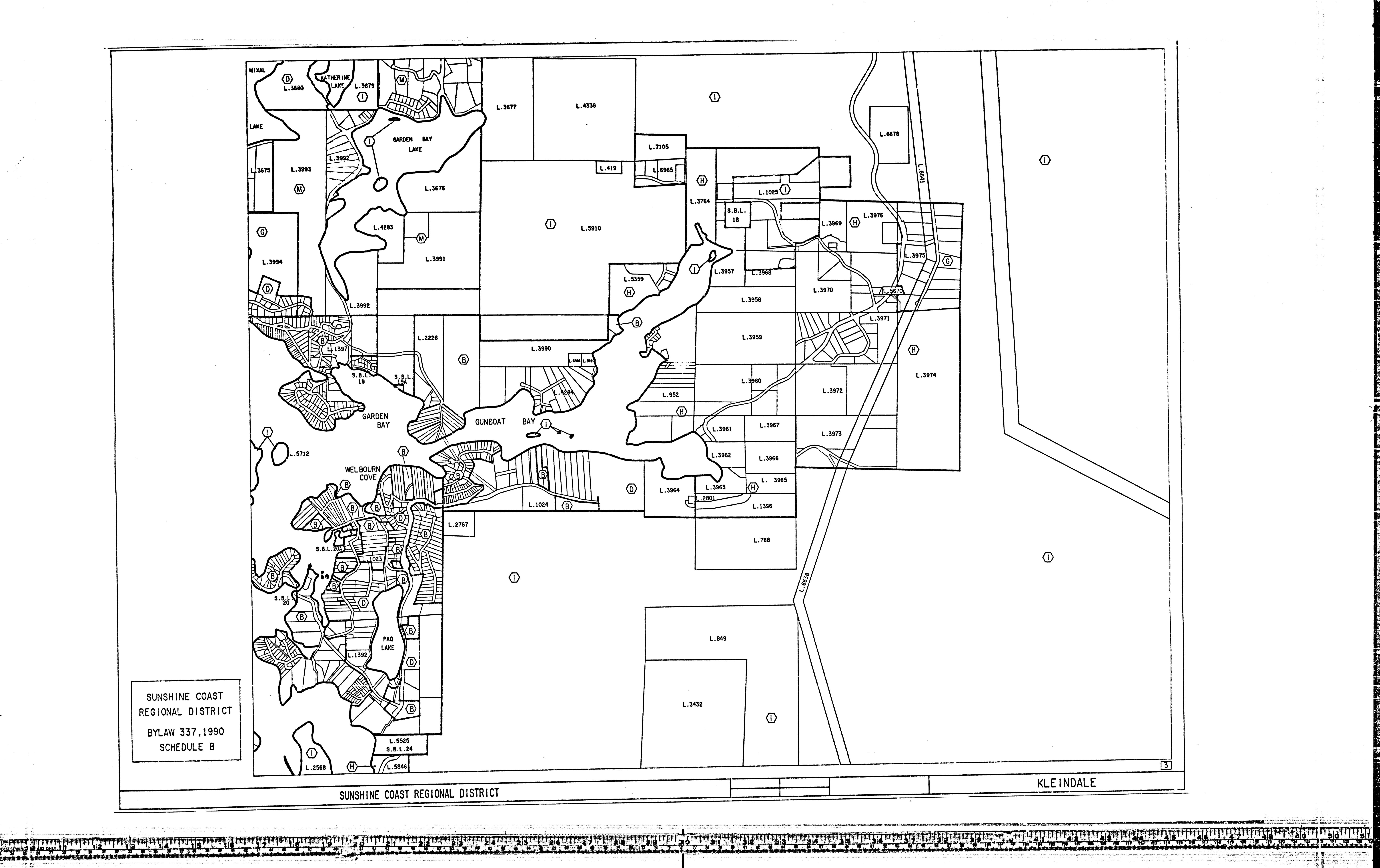
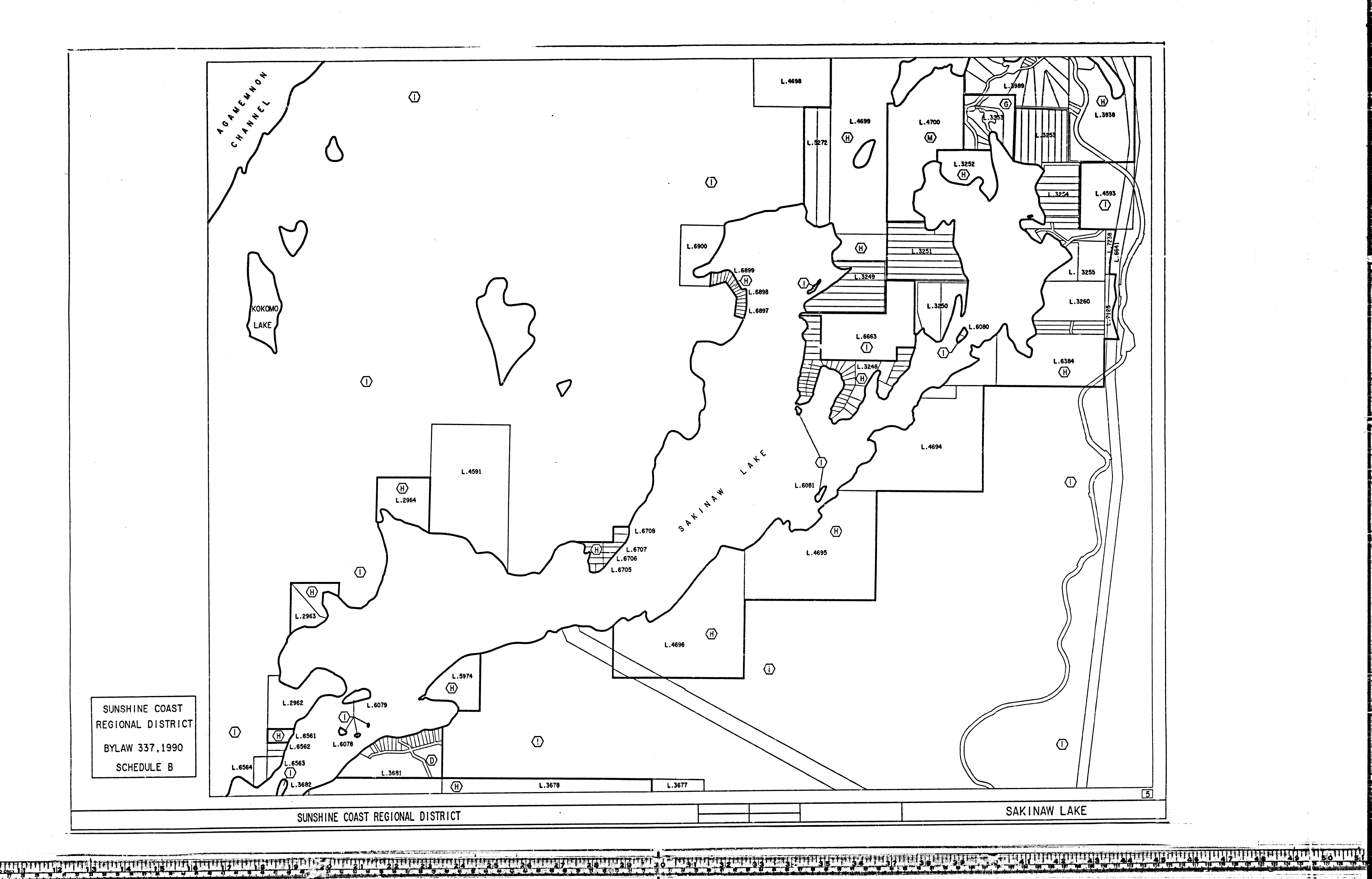
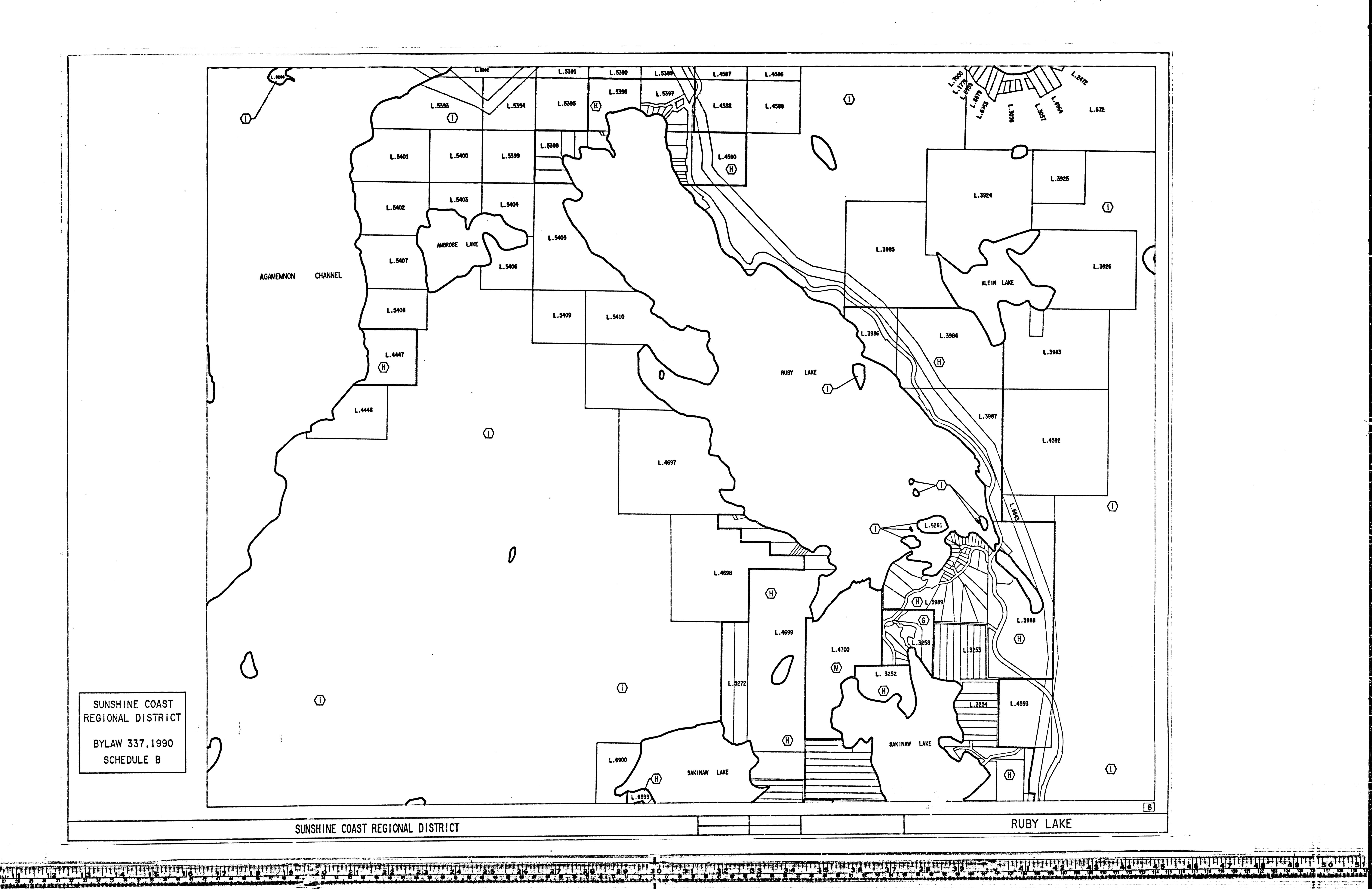
ELECTORAL AREA A ELECTORAL AREA B L. 1485 L. 6322 L. 4548 L. 4542 L. 4547 . 4538 L. 4539 L. 4540 L. 4541 L. 4549 SUNSHINE COAST REGIONAL DISTRICT L. 3195 L. 4544 BYLAW 337,1990 SCHEDULE B L. 2819 MIDDLEPOINT SUNSHINE COAST REGIONAL DISTRICT

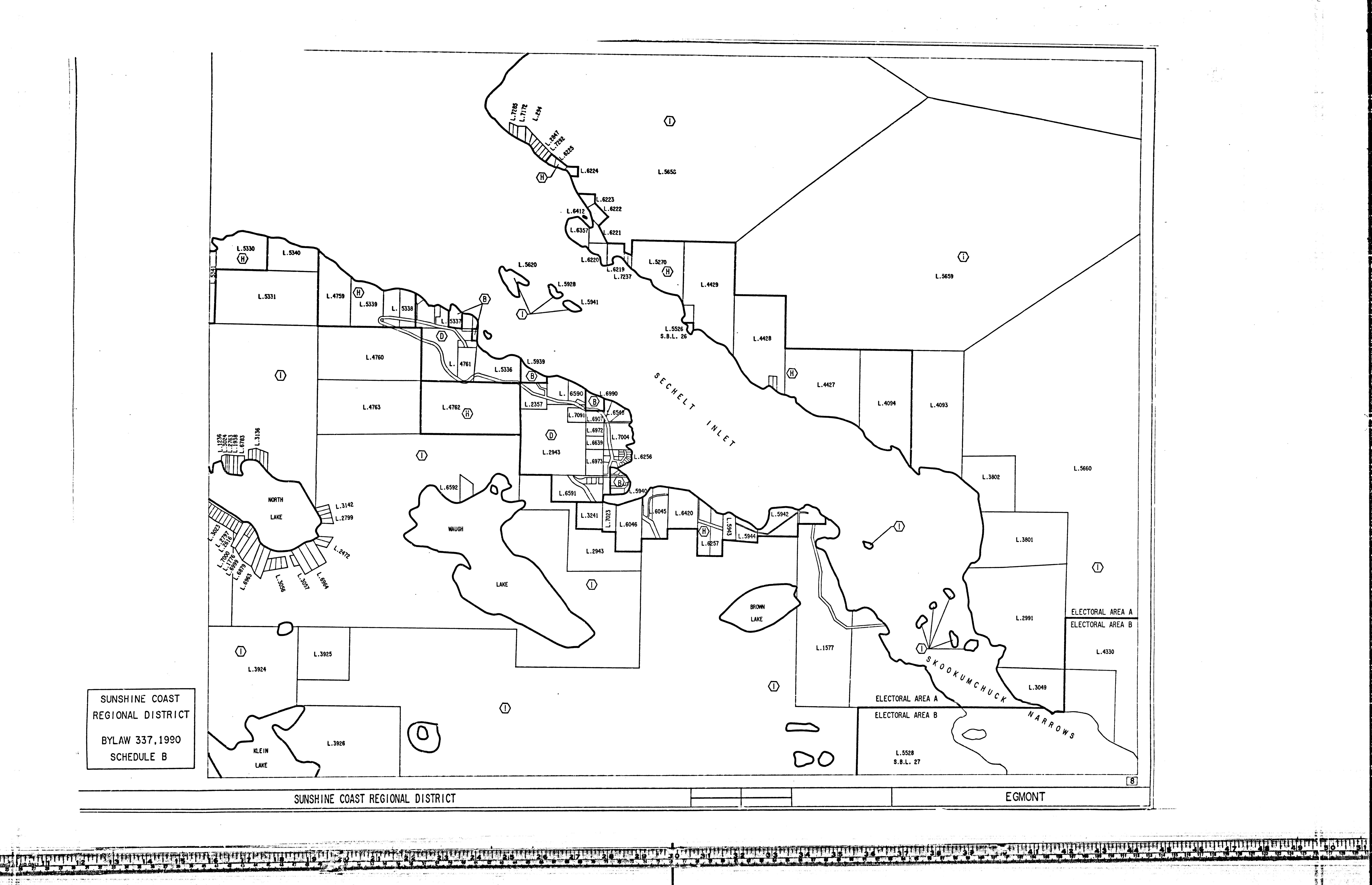


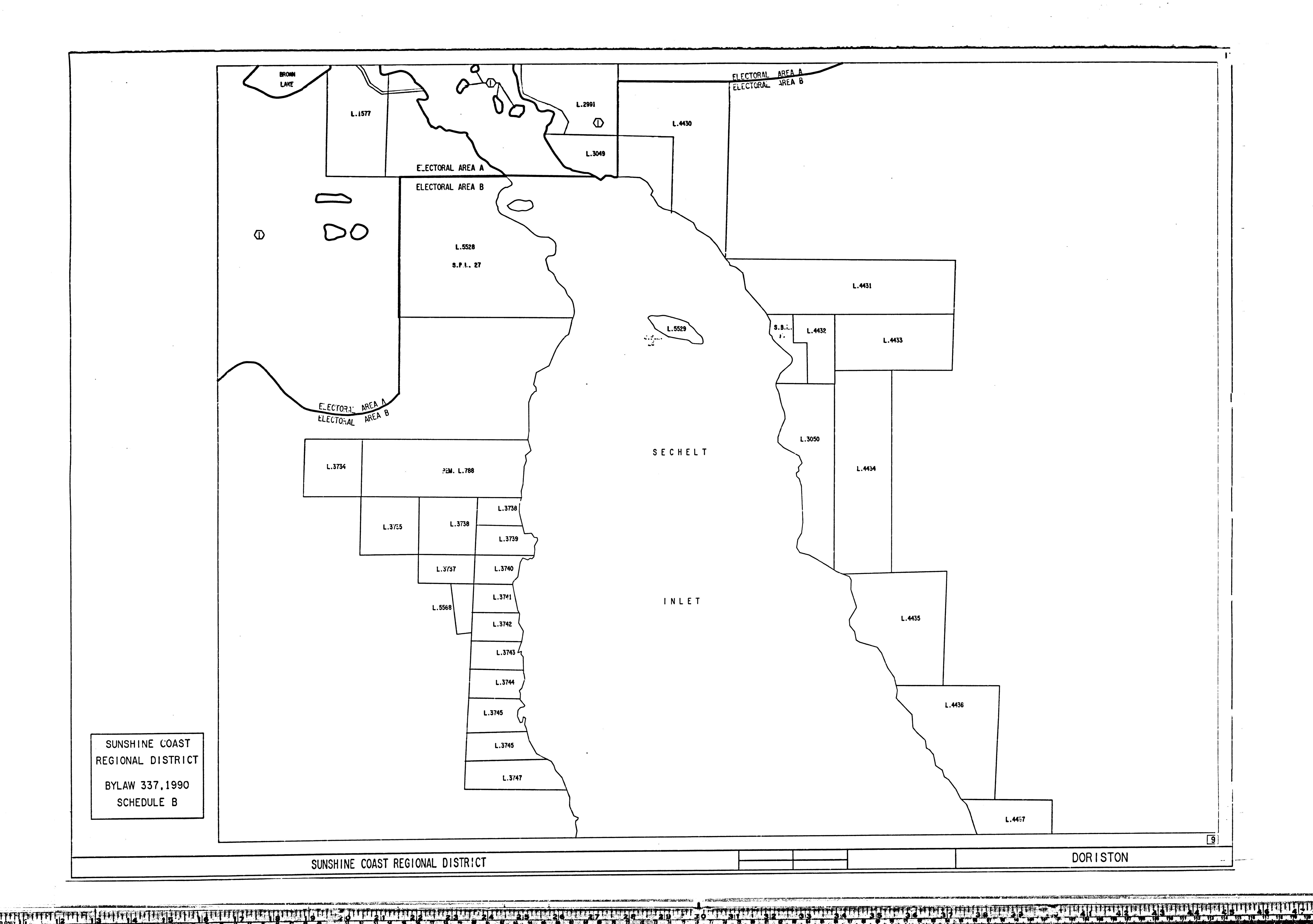


MIXAL LAKE SUNSHINE COAST REGIONAL DISTRICT BYLAW 337,1990 SCHEDULE B SUNSHINE COAST REGIONAL DISTRICT GARDEN BAY 

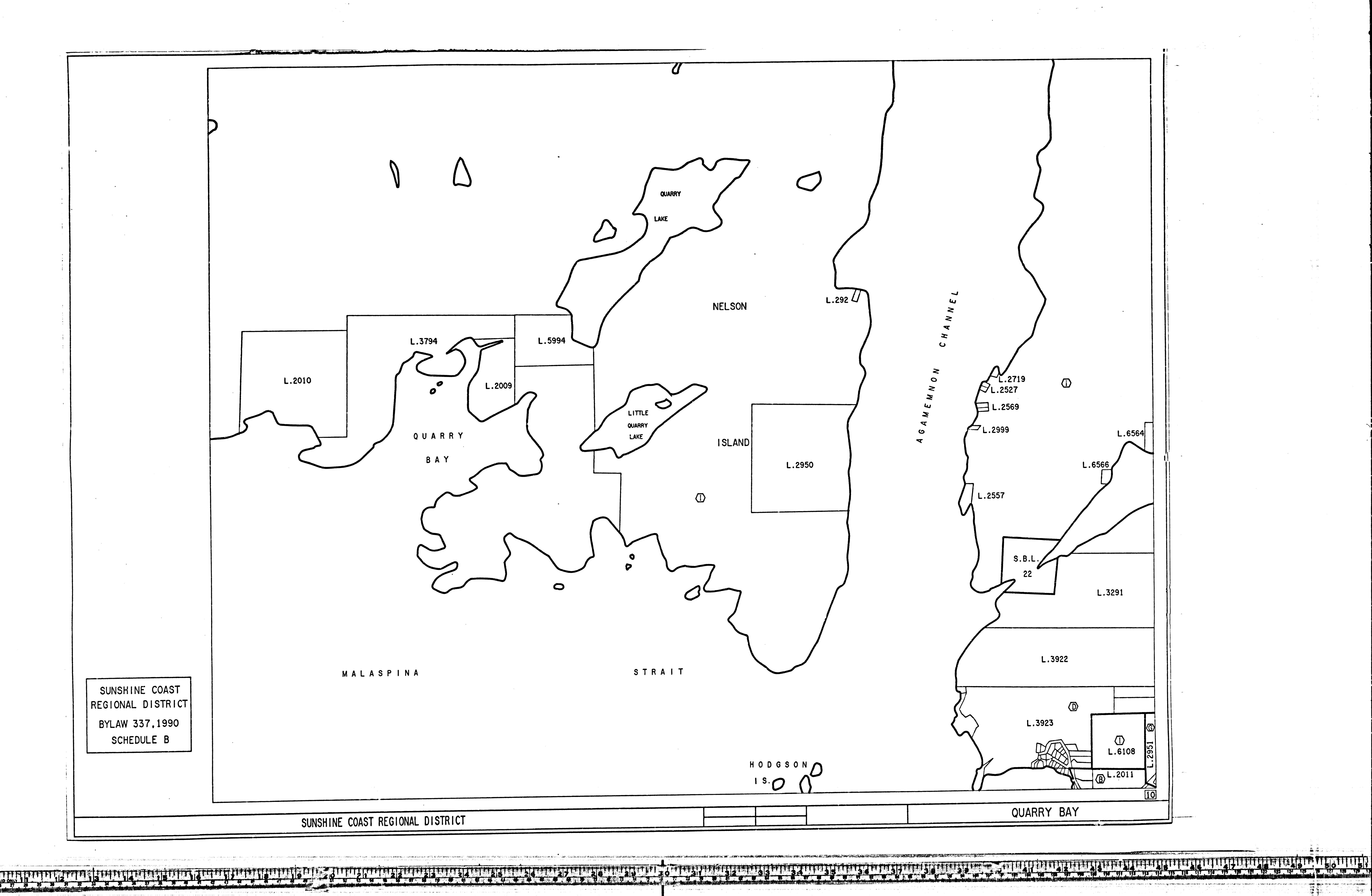


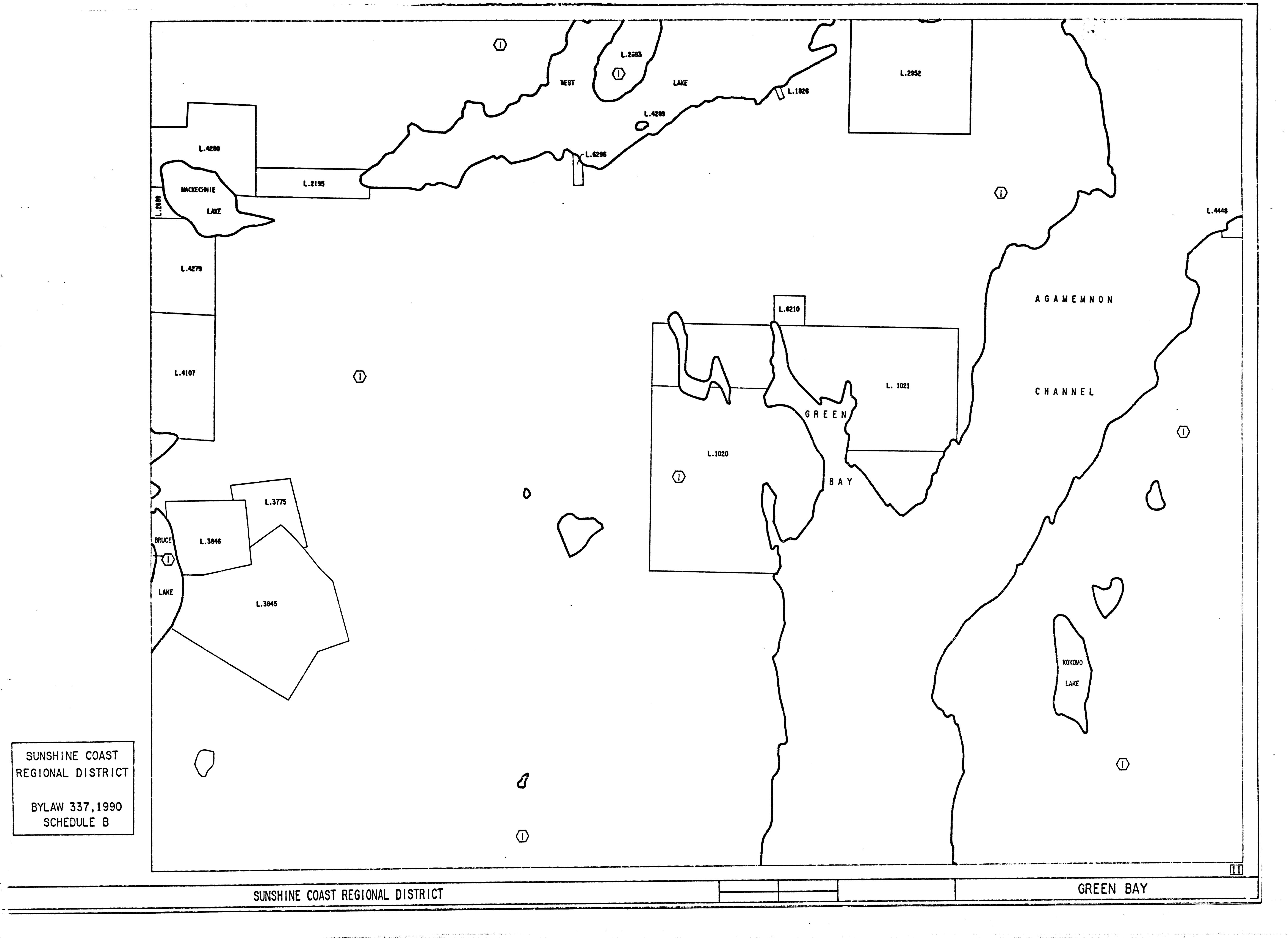




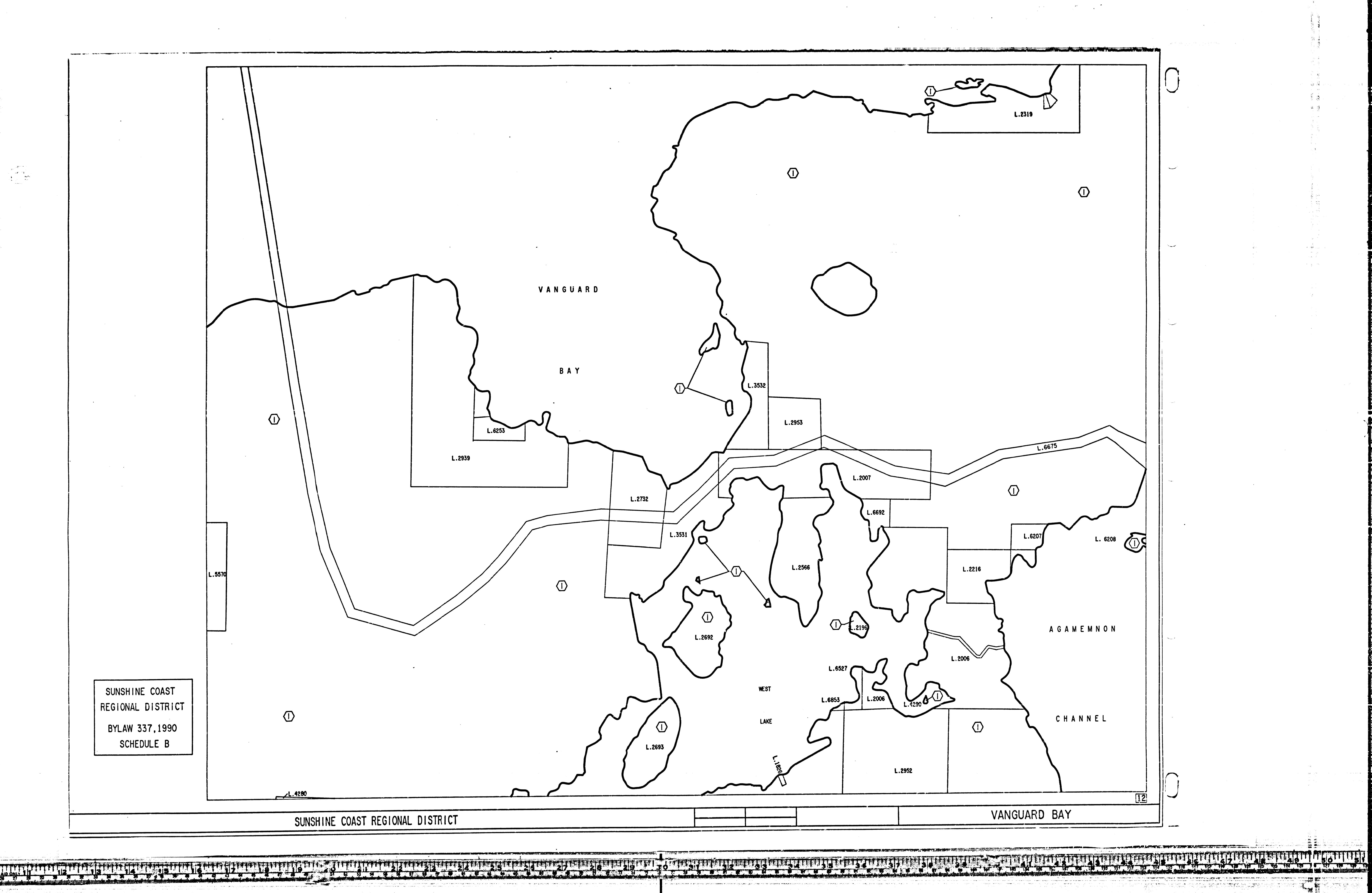


· ·

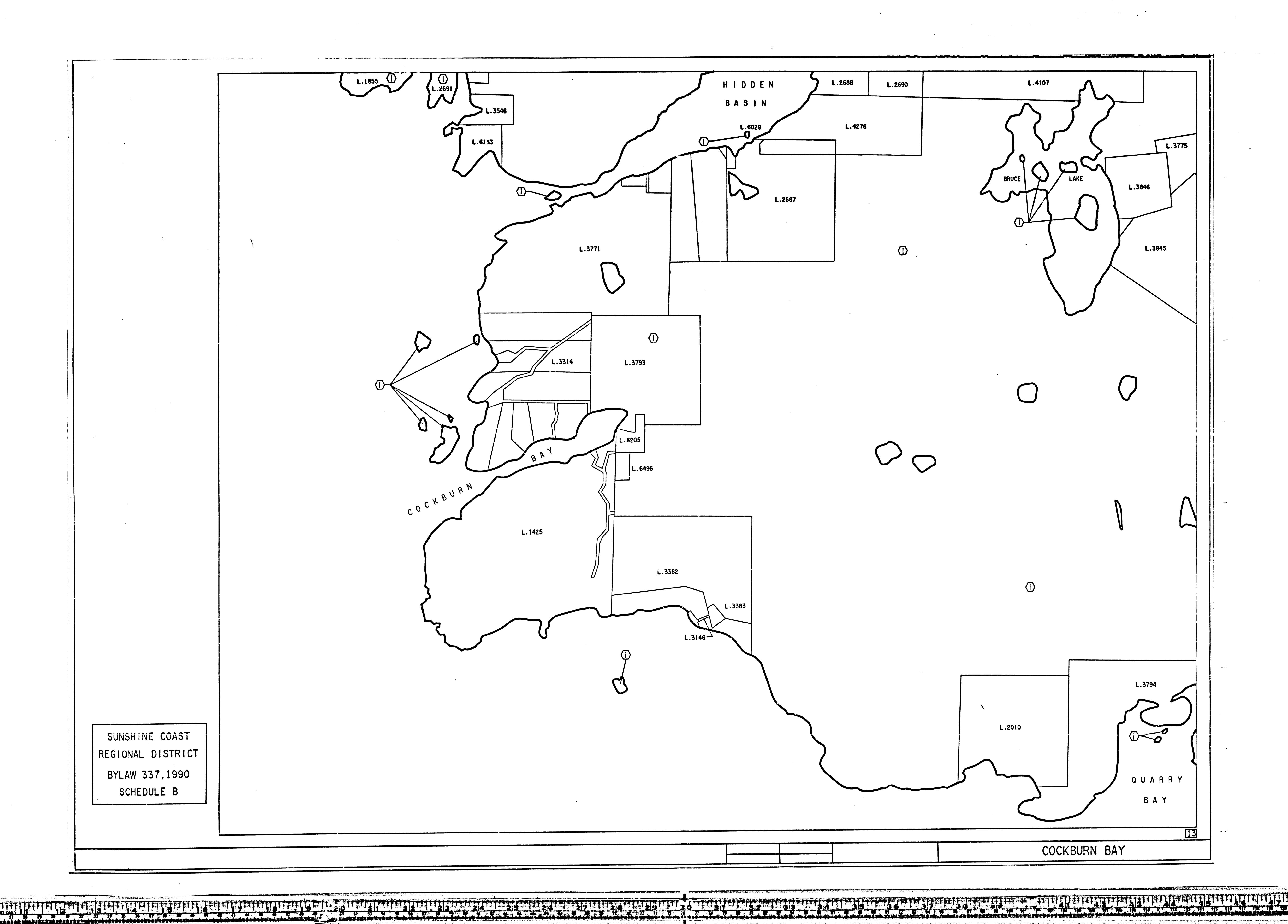


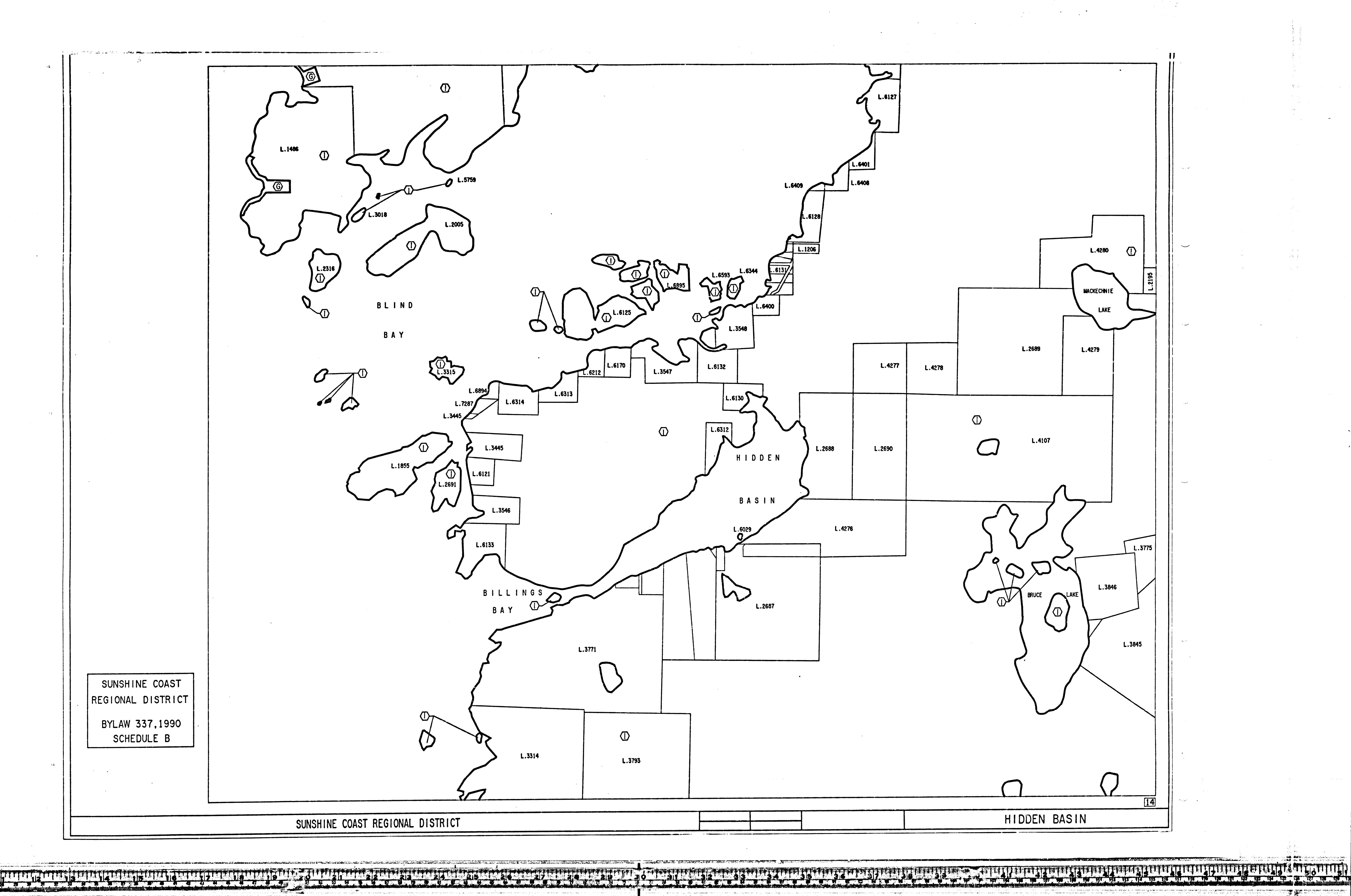


The state of the s ON THE REPORT OF A STATE OF A STA

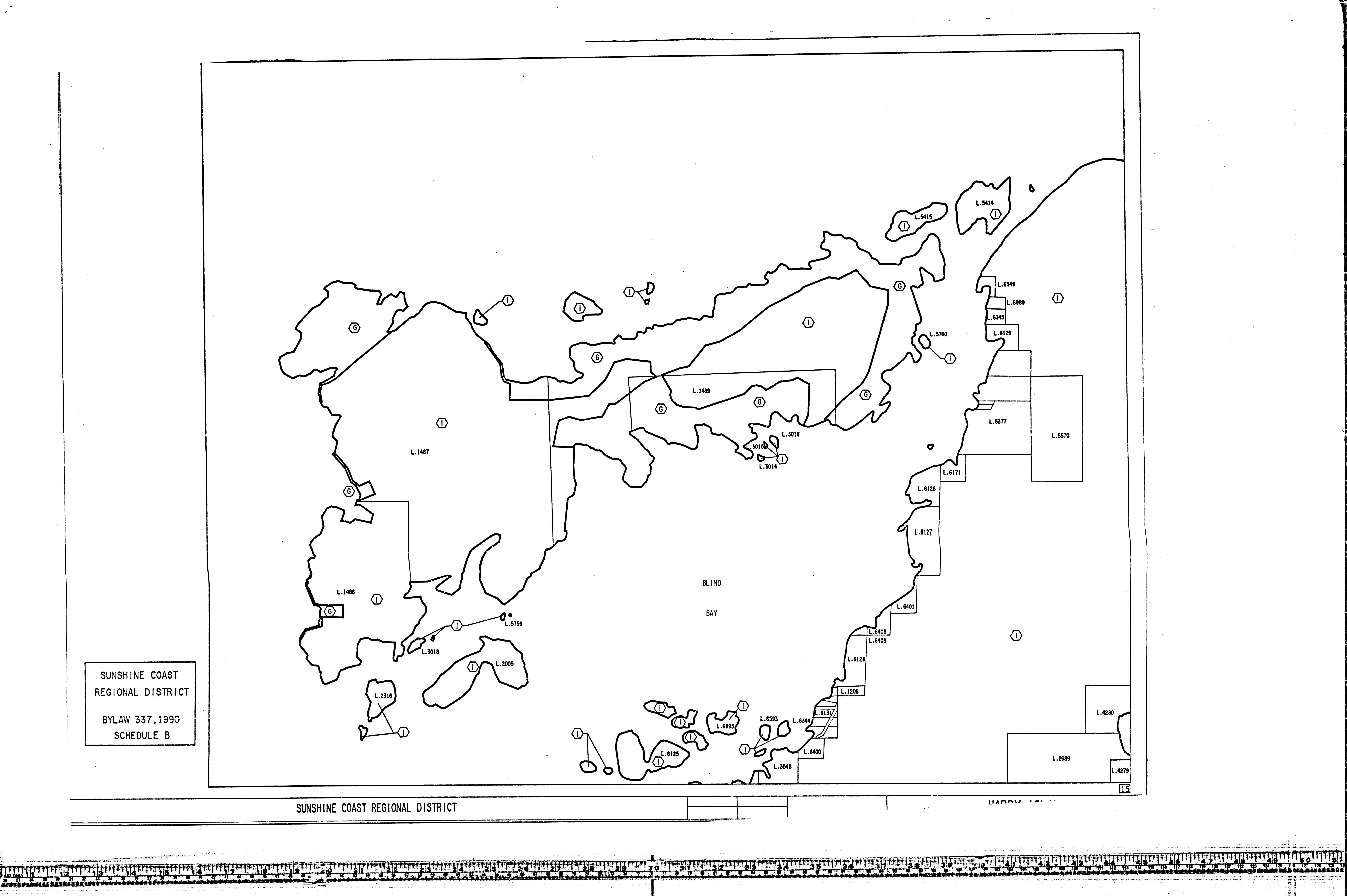


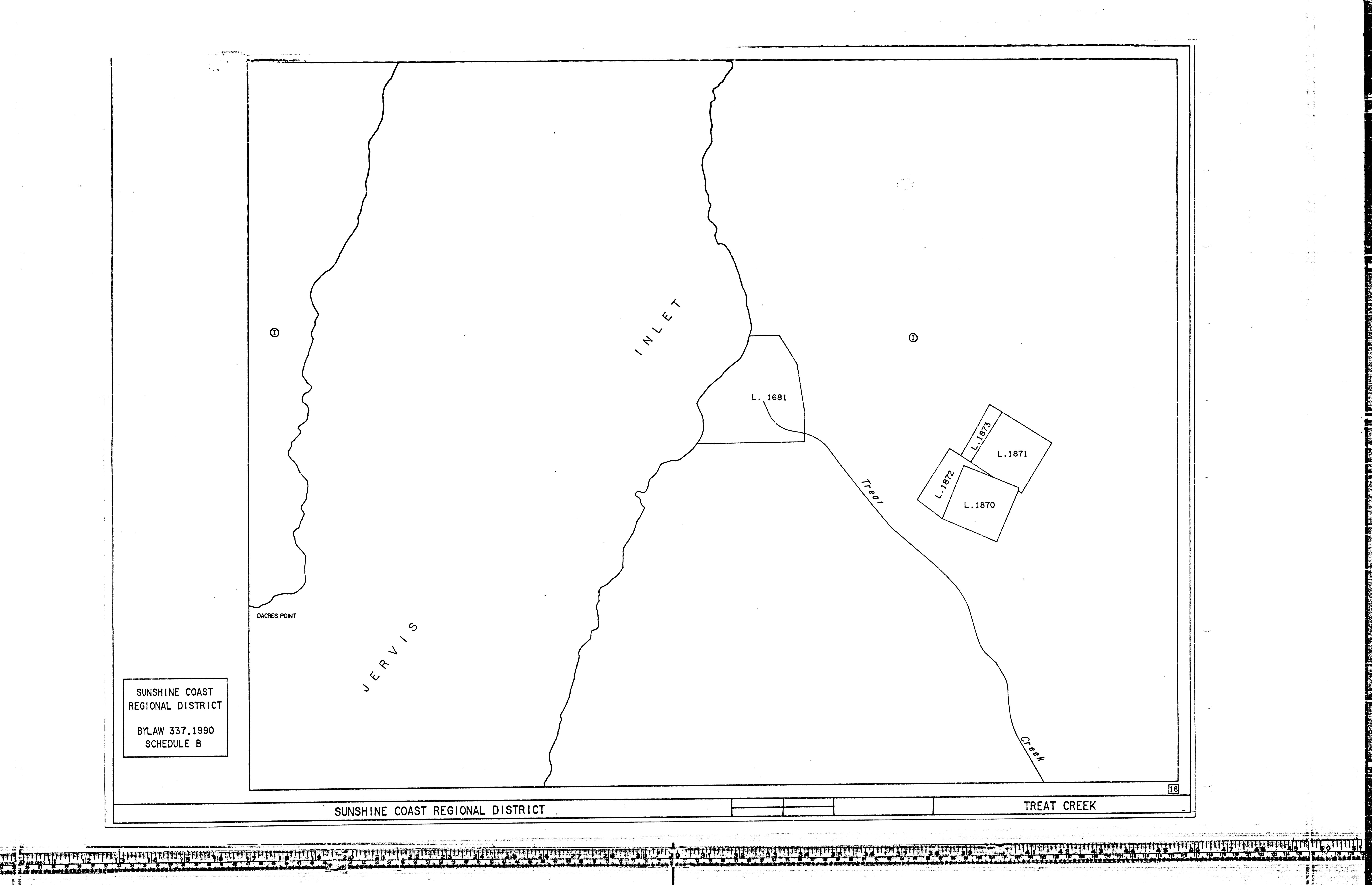
THE SECTION OF THE SE





e a 👣 🔭 which is the state of the contract o





L.3518 L.3526 L.4211 / L.4212 / L.3539 L. 3516 L. 3517 L.3522 L.3530 0 L.3519 L.3521 L.5567 SUNSHINE COAST REGIONAL DISTRICT L.5271 BYLAW 337,1990 SCHEDULE B S.B.L. 12A PRINCESS LOUISA INLET SUNSHINE COAST REGIONAL DISTRICT 

EMP ALL